


ARARAT RIVER PROJECT – PARTNERSHIP PERFECTION

Darin Young Pilot View RC&D Winston-Salem, NC pilotviewrcd@gmail Alan Walker Resource Institute Winston-Salem, NC awalker@ resourceinstituteinc.org

ARARAT RIVER PROJECT

The Ararat River runs through Mount Airy, North Carolina. It is an on going, multi-phase project with several government, private and nonprofit partners. The project started as way to protect critical infrastructure for the city.







EXTREME STREAMBANK EROSION



PARTNERS

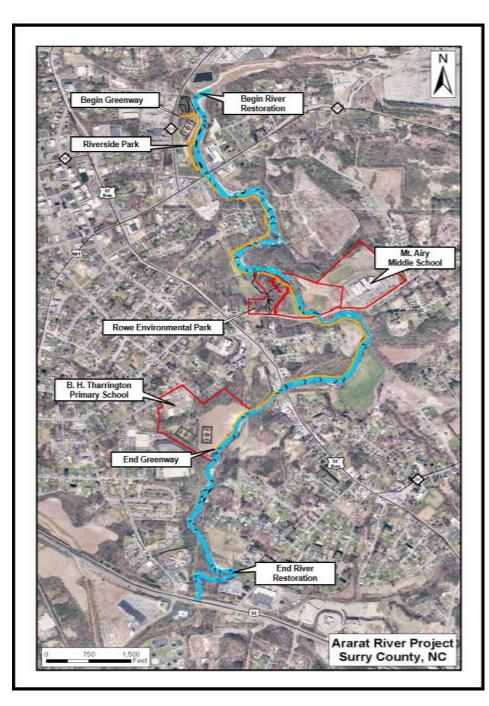
- City of Mount Airy -Public Works & Parks and Recreation Department
- Resource Institute
- Pilot View RC&D
- Surry Soil and Water Conservation District
- Trout Unlimited





Scope of the Project







FUNDING SOURCES


- City of Mount Airy
- NC Clean Water Management Trust Fund
- NC Park and Recreation Trust Fund

- Division of Water Resources
- NCDOT
- Private Landowners

RESULTS

- Mount Airy, NC Surry County
- 7 Phases
- Started in 2012
- 12.57 miles of river restoration
- 6.28 miles of riverside greenway





RESULTS

- Renovated Riverside Park and constructed two additional parks
- Permanent conservation easements along the entire river corridor (100'min)






RESULTS

- 3 stormwater BMPs
- Businesses Relocating on Greenway
- Increased Tourism
- New Recreational Opportunities
- Community Wellness













































THANKYOU!

PILOTVIEWRCD@GMAIL.COM

PILOTVIEW.ORG